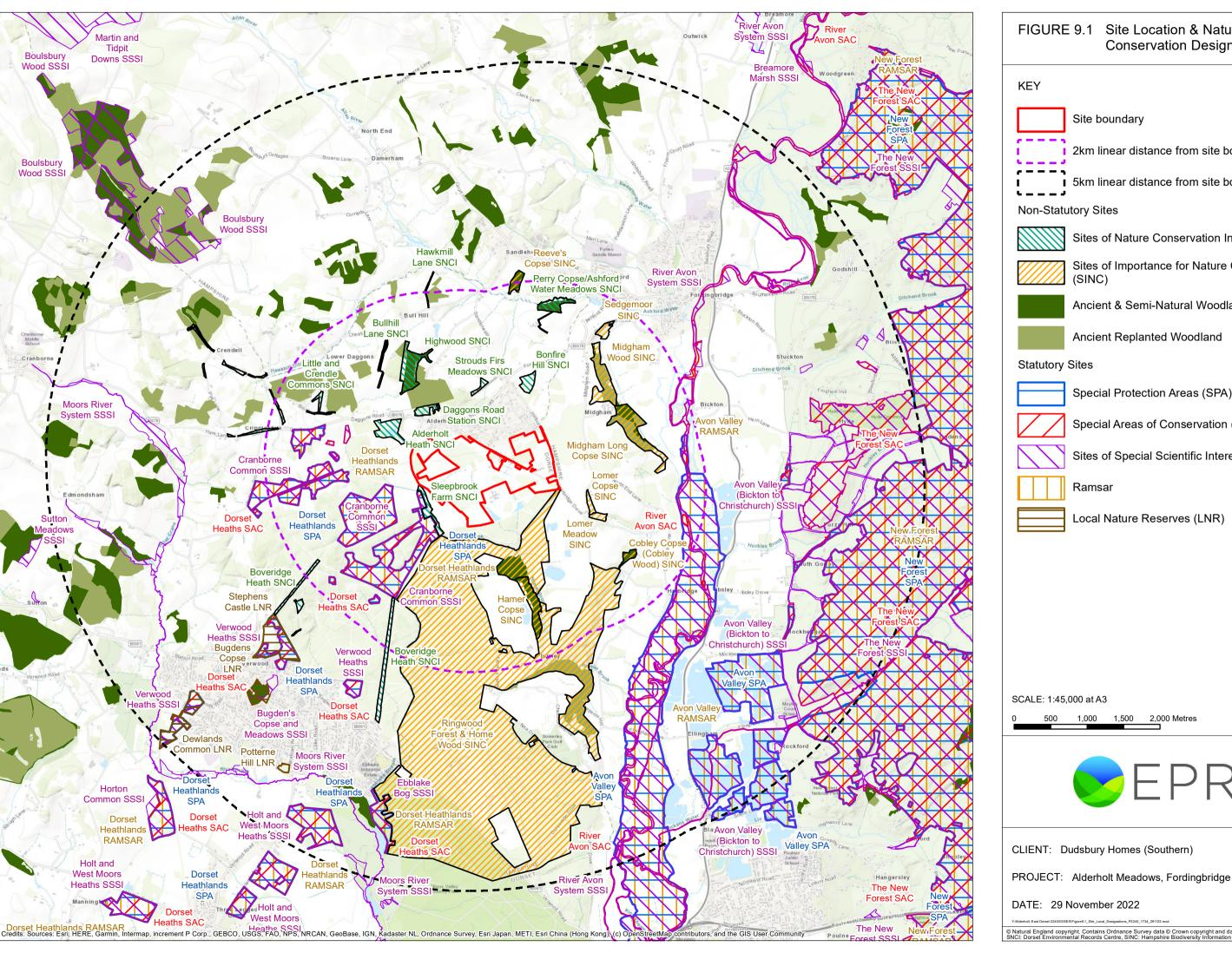
# Alderholt ES Volume 2 Figures B.

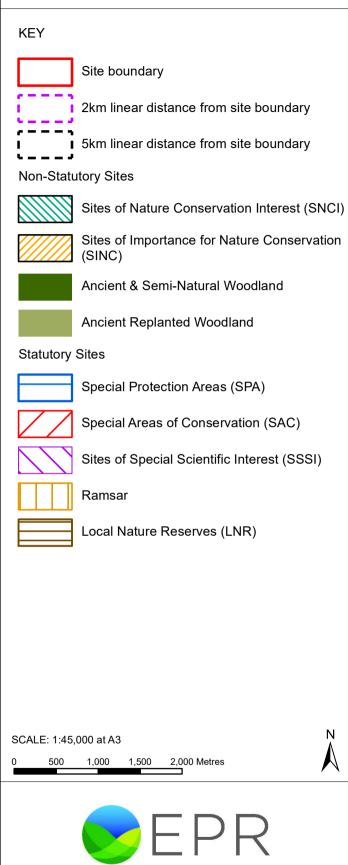


# ENVIRONMENTAL STATEMENT – ALDERHOLT MEADOWS, FORDINGBRIDGE VOLUME 2 – ES FIGURES

Figure 1.1	Site Location
Figure 2.1	EIA Process
Figure 5.1	Land Use Parameter Plan
Figure 5.2	Access and Movement Parameter Plan
Figure 5.3	Density Parameter Plan
Figure 5.4	Green Infrastructure Parameter Plan
Figure 5.5	Indicative Masterplan
Figure 6.1	Early 2018 Concept Plan
Figure 6.2	Late 2018 Concept Plan
Figure 9.1	Site Local Designations
Figure 9.2	Habitats
Figure 9.3	Key Species Summary
Figure 9.4	Ecological Enhancements
Figure 9.5	SANG Features
Figure 11.1	Existing Watercourse
Figure 11.2	Surface Water Flow Paths
Figure 11.3	Flood Zones
Figure 11.4	Surface Water Flood Risk
Figure 11.5	Catchment Areas
Figure 11.6	Site Wide Drainage Strategy
Figure 14.1	Construction Phase Assessment
Figure 14.2	Receptor Locations



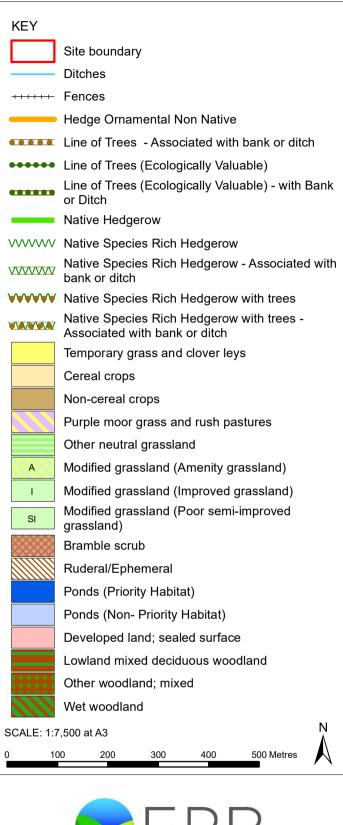
# FIGURE 9.1 Site Location & Nature **Conservation Designations**



© Natural England copyright. Contains Ordnance Survey data © Crown copyright and database right 2022. SNCI: Dorset Environmental Records Centre, SINC: Hampshire Biodiversity Information Centre



# FIGURE 9.2 Baseline Habitats





CLIENT: Dudsbury Homes (Southern)

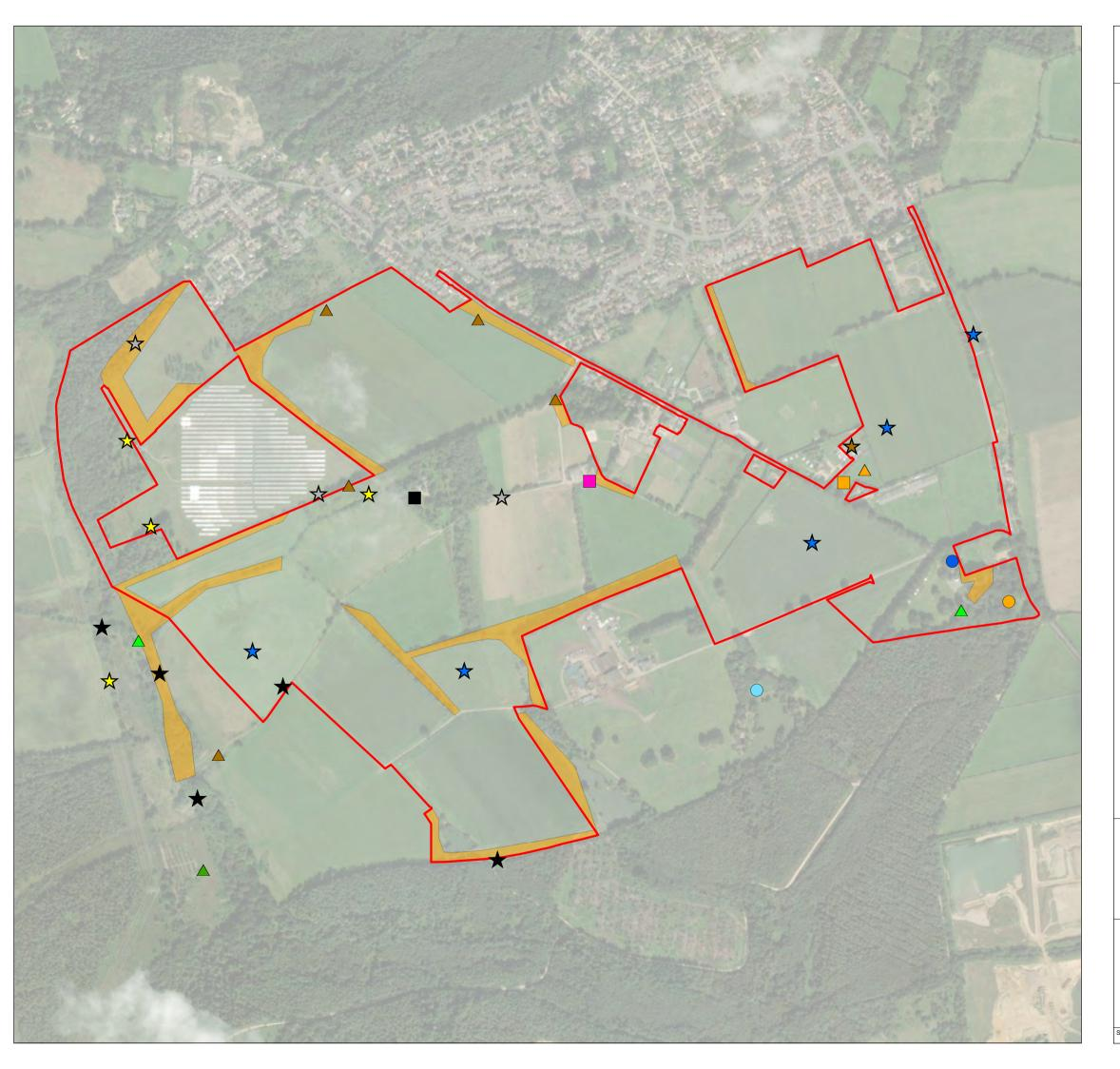
PROJECT: Alderholt Meadows, Fordingbridge

DATE: 29 November 2022

TIL. 29 NOVEIIIDEI 2022

P22/40

urce: Esri, Maxar, Earthstar Geographics, and the GIS User Community



# FIGURE 9.3 Key Species Summary

KEY

Site boundary

### Bats

- B2 Bat roost for 9 Brown Long-eared maternity roost; Low no. Brown Long-eared hibernation; 1 Greater Horseshoe day roost
- B5 Bat (day) roost for 1 Brown Long-eared and 2 Common Pipistrelles
- B14 Bat (day) roost for 1 Common Pipistrelle, 1 Soprano Pipistrelle
- Habitat of relative importance for bats (based on consistency & abundance of observed activity)

### **Great Crested Newts**

- P2 +ve Great Crested Newt eDNA in 2019
- P3 +ve Great Crested Newt eDNA in 2019
- P12 +ve Great Crested Newt eDNA in 2019. Great Crested Newt present in 2021 survey

### Reptiles

- ▲ Common Lizard/Slow-worm
- △ Common Lizard/Slow-worm Low numbers
- △ Grass Snake/Common Lizard/Slow-worm
- Smooth Snake

## Birds

 $\bigstar$ 

B4 - Barn Owl roost

Frequent Nightjar activity in this general area in 2021

Occasional Nightjar activity in this general area in 2021

Skylark territory in 2021

Yellowhammer territory in 2021

SCALE: 1:7,500 at A3

 $\Rightarrow$ 

7,500 at A3
00 200 300 400 500 Metres



CLIENT: Dudsbury Homes (Southern)

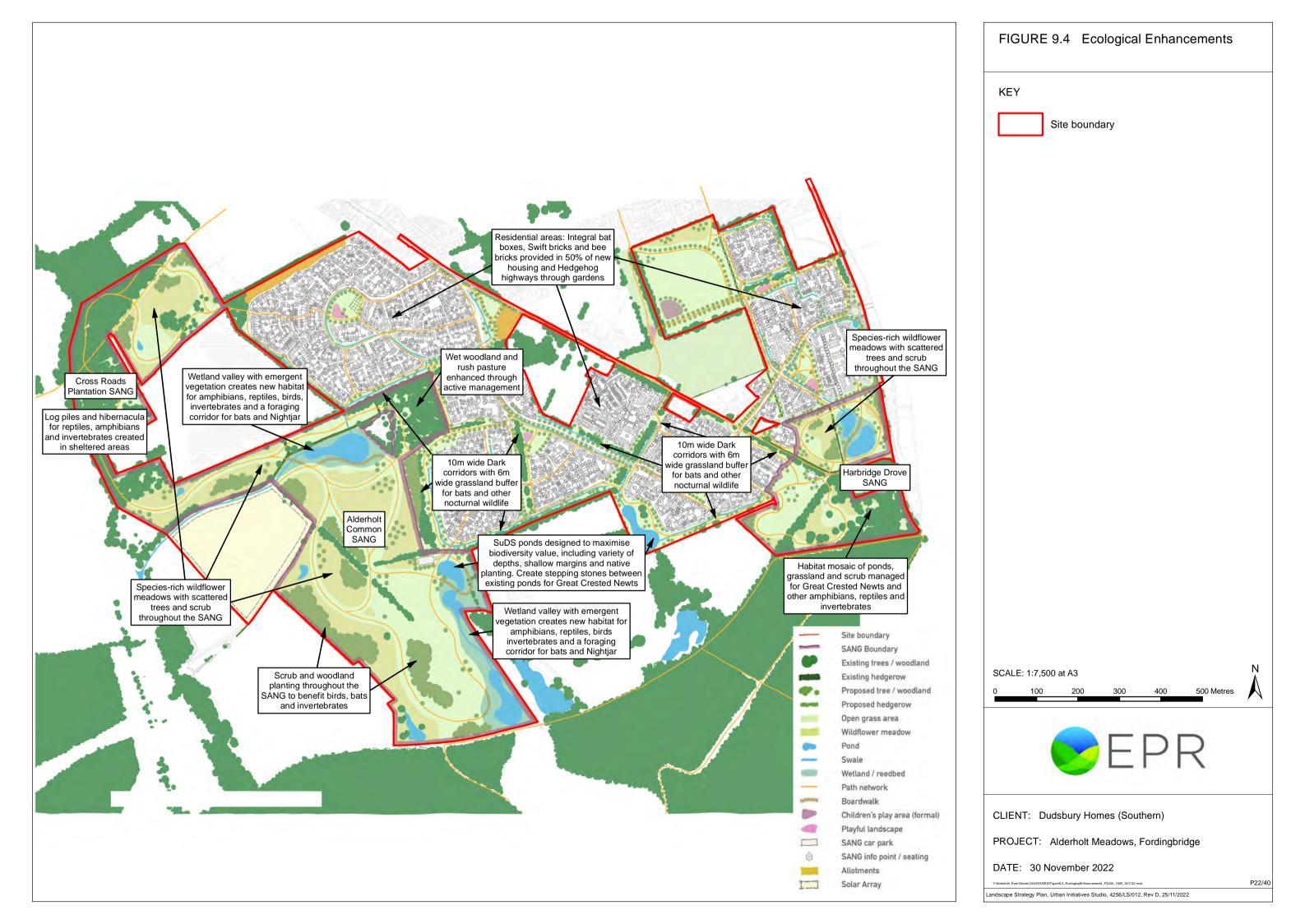
PROJECT: Alderholt Meadows, Fordingbridge

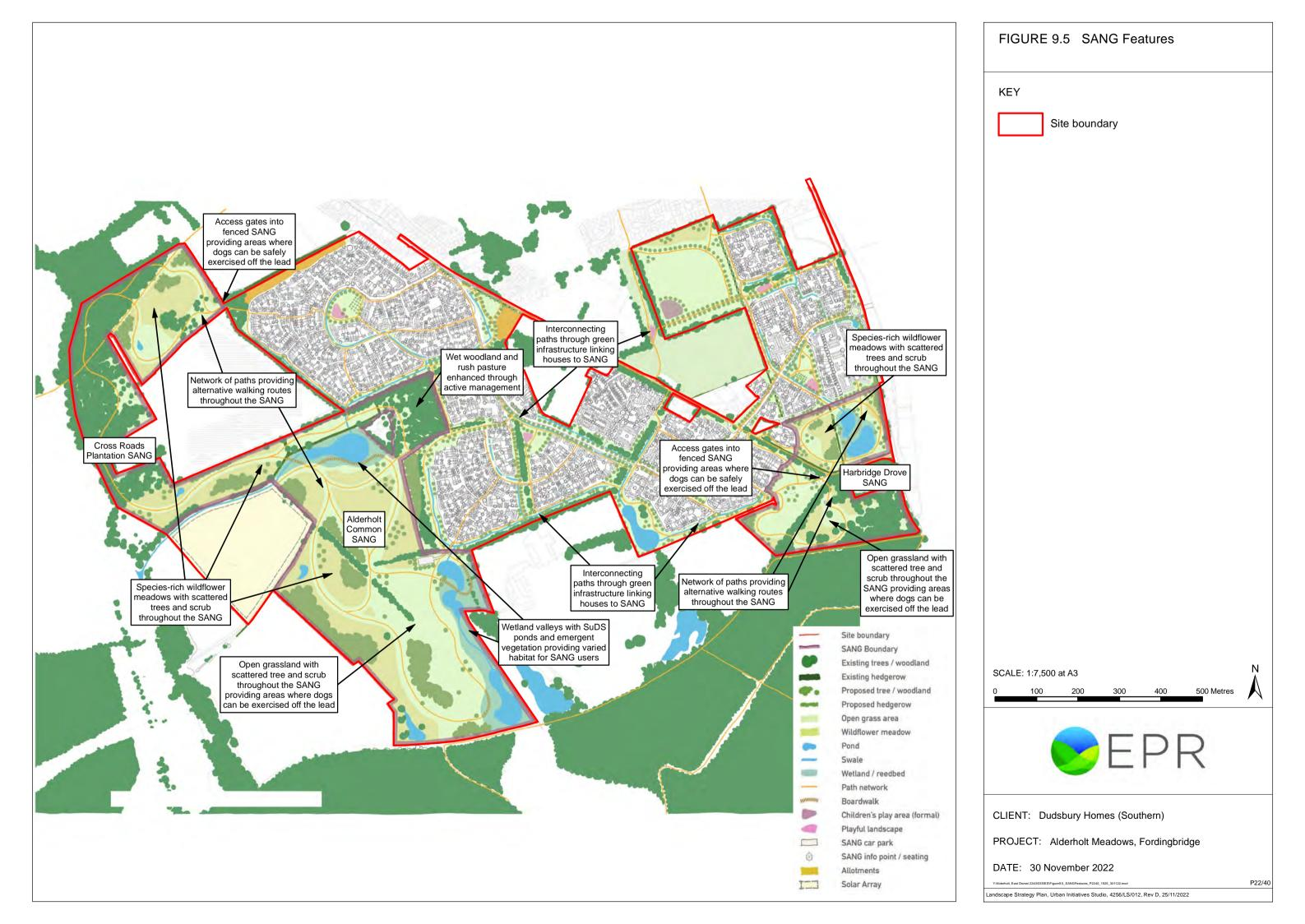
DATE: 29 November 2022

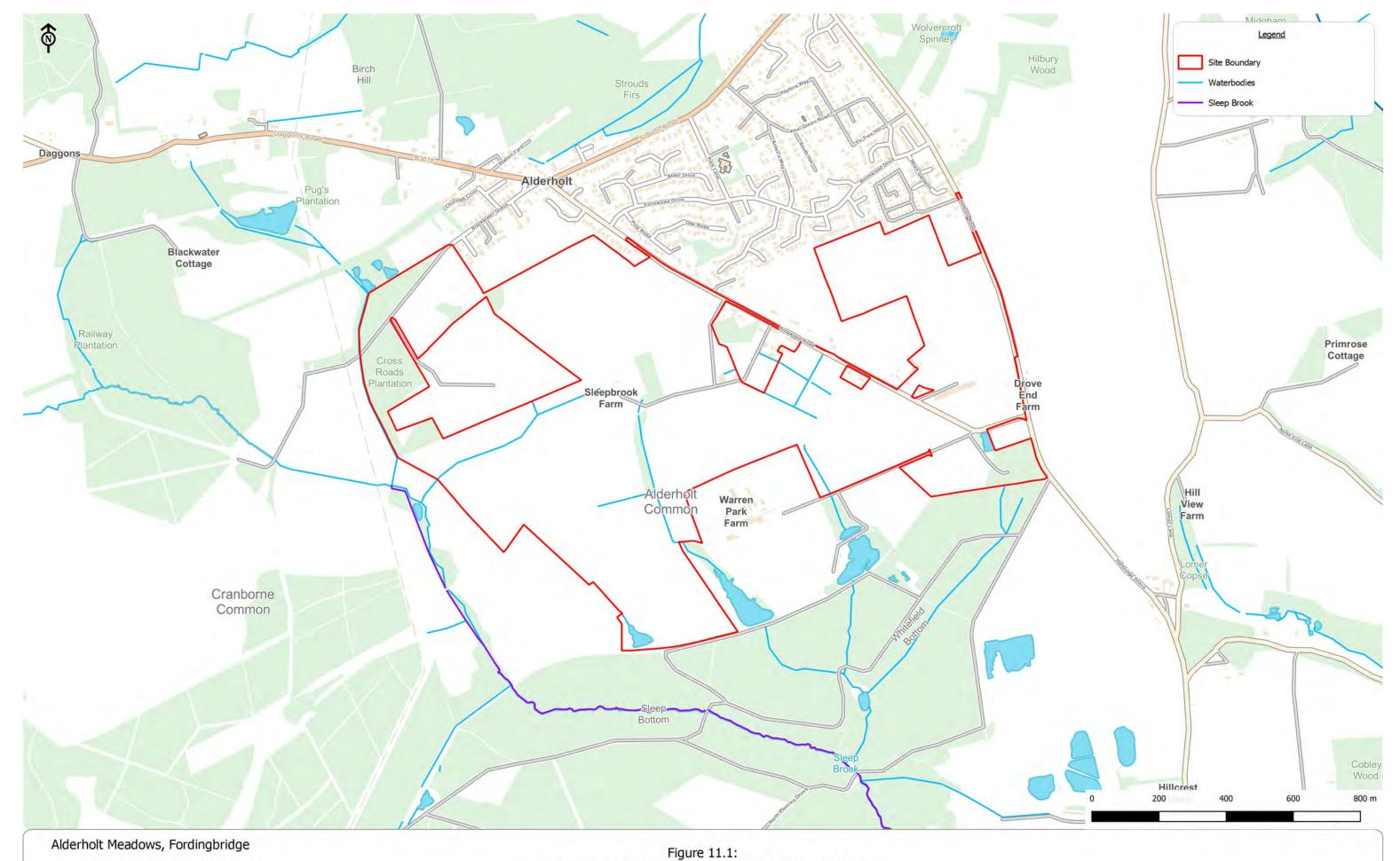
Alderholt, East Dorset 2240/GIS/ES/Figure9.3\_Key\_Species\_Summary\_P2240\_1840\_291122.mxd

P22/40

ource: Esri, Maxar, Earthstar Geographics, and the GIS User Community







Client: Dudsbury Homes (Southern)

Scale:

1:10000@A3
CampbellReith OS Copyright: © Crown copyright. All rights reserved. Licence number 100020027
Contains Ordnance Survey data © Crown copyright and database right 2022.

Job Number:

13577
Drawn by - Checked by:

RP - DS
Drg No - Status/Revision:

File location:

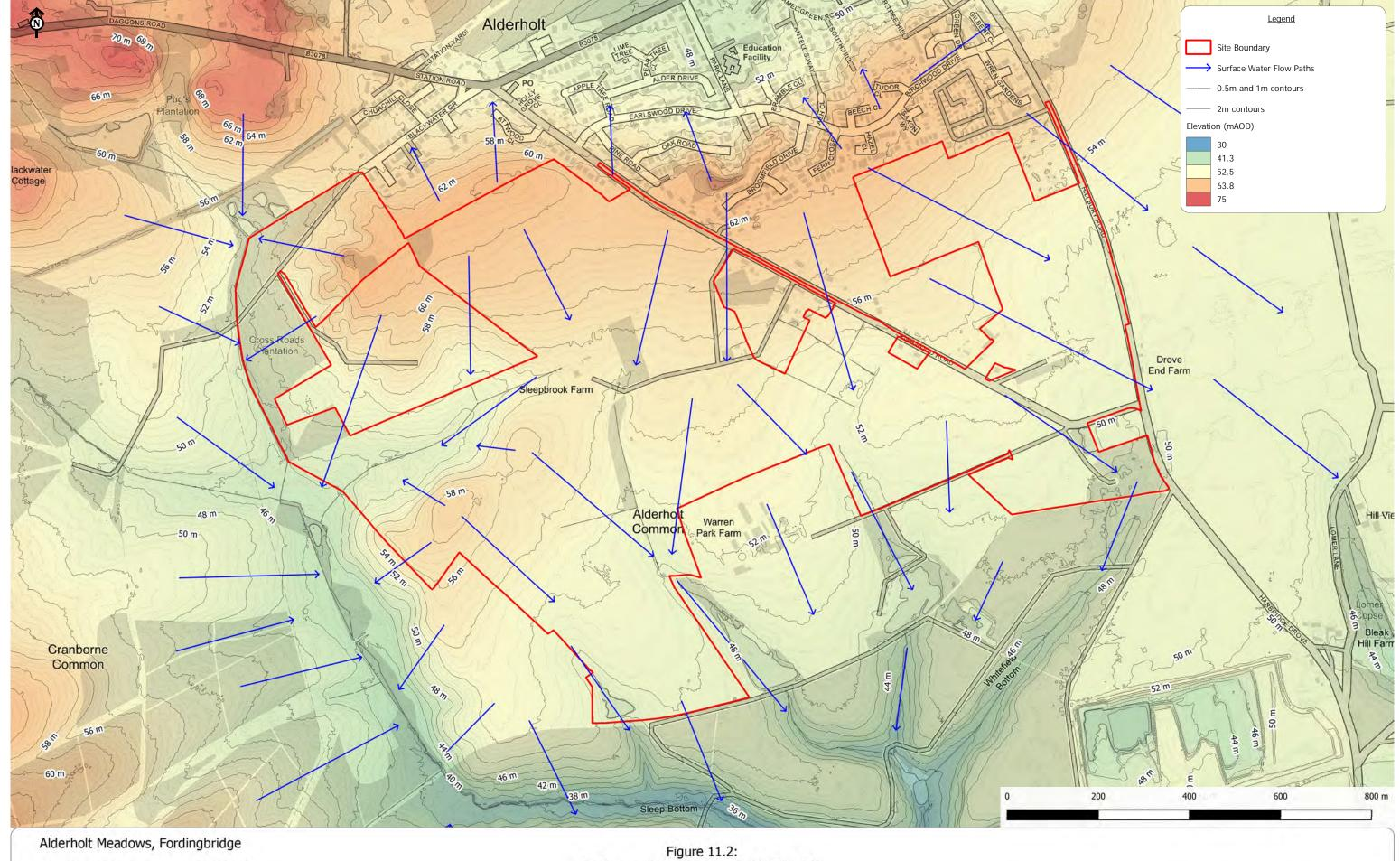
N:\13500 - 13749\13577 R - Land South and West of Alderholt\Project\_Workspaces\ES (pdf in Outputs)

Date (Revision History):

29/11/2022 (P1, First Issue, 29/11/22, RP)

Watercourses and water bodies within and adjacent to the Site

CampbellReith



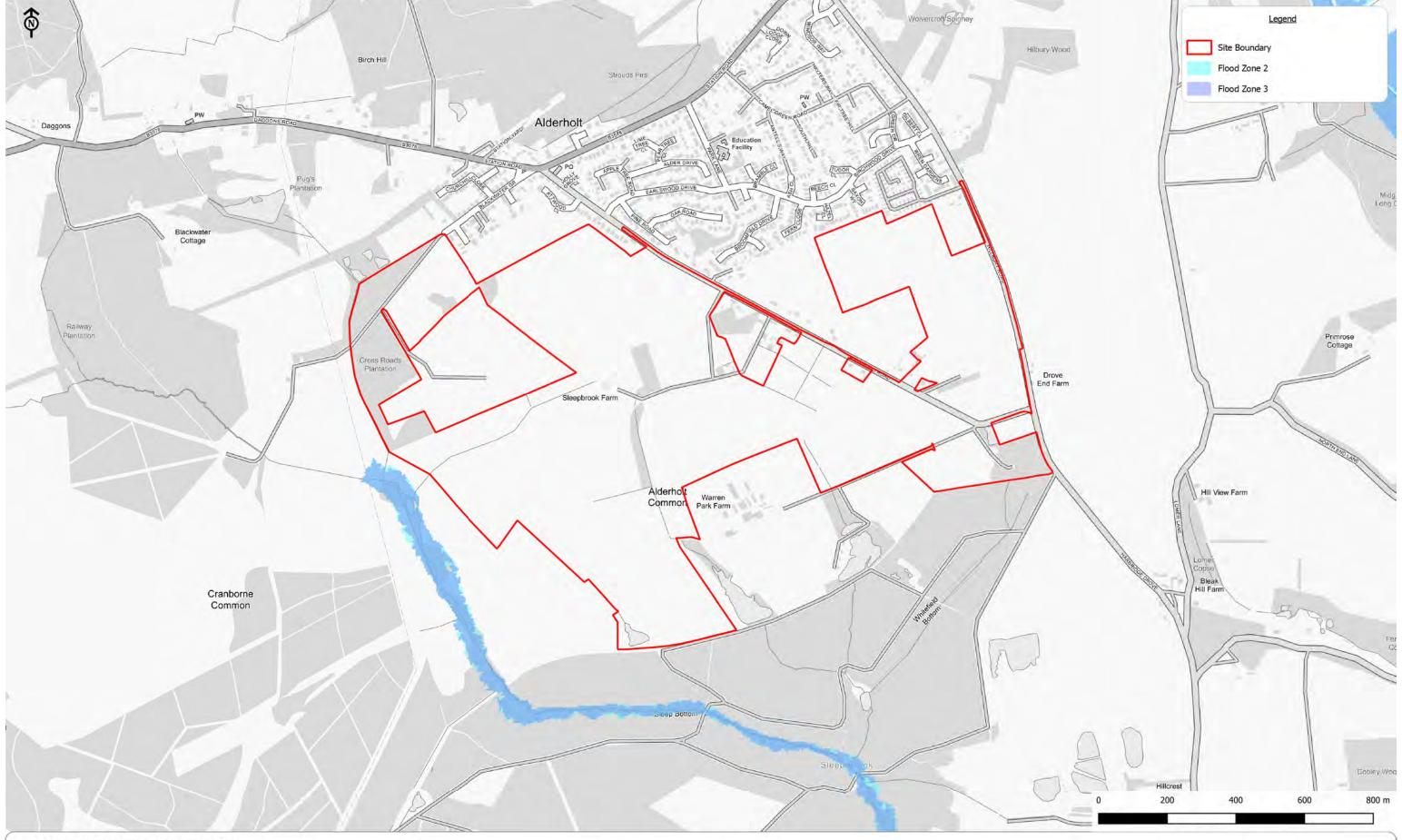
Scale: 1:7500@A3
CampbellReith OS Copyright: © Crown copyright. All rights reserved. Licence number 100020027
Contains Ordnance Survey data © Crown copyright and database right 2022. Copyright © Environment Agency 2022.

Job Number: 13577
Drawn by - Checked by: RP - DS
Drawn by - Checked by: RP - DS
Drig No - Status/Revision: 13577-CRH-XX-XX-FG-G-7015 - P1
File location: N:\13500 - 13749\13577 R - Land South and West of Alderholt\Project\_Workspaces\ES (pdf in Outputs)
Date (Revision History): 29/11/2022 (P1, First Issue, 29/11/22, RP)

Client: Dudsbury Homes (Southern)

Surface water flow paths and LiDAR data

CampbellReith 



Alderholt Meadows, Fordingbridge

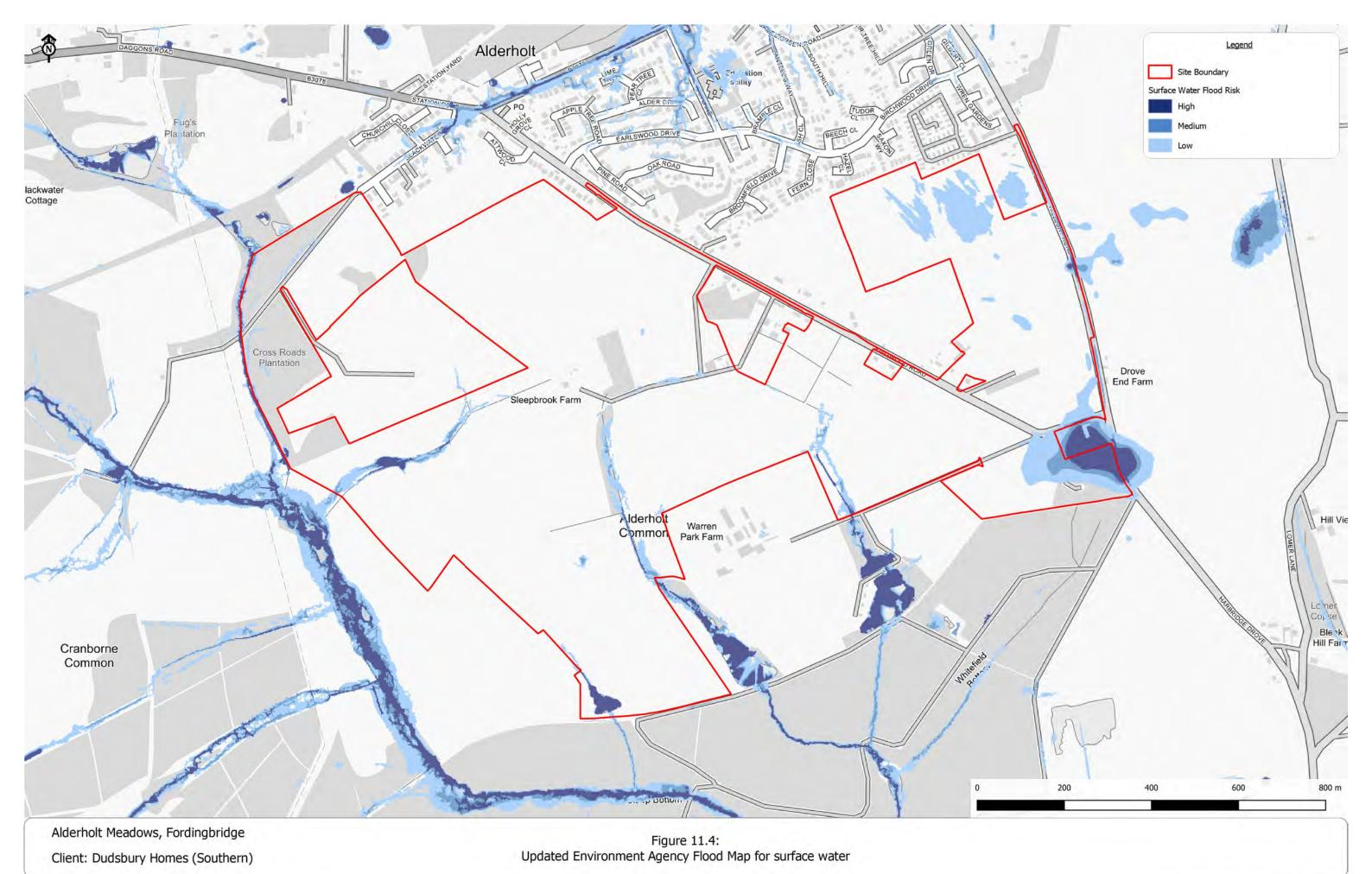
Client: Dudsbury Homes (Southern)

Figure 11.3: Updated Environment Agency Flood Mapping

Scale:
1:10000@A3
CampbellReith OS Copyright: © Crown copyright. All rights reserved. Licence number 100020027
Contains Ordnance Survey data © Crown copyright and database right 2022. Copyright © Environment Agency 2022.

Job Number:
13577
Drawn by - Checked by:
RP - DS
Drg No - Status/Revision:
File location:
N:\13500 - 13749\13577 R - Land South and West of Alderholt\Project\_Workspaces (pdf in Outputs)
Date (Revision History):
29/11/2022 (P1, First Issue, 29/11/22, RP)

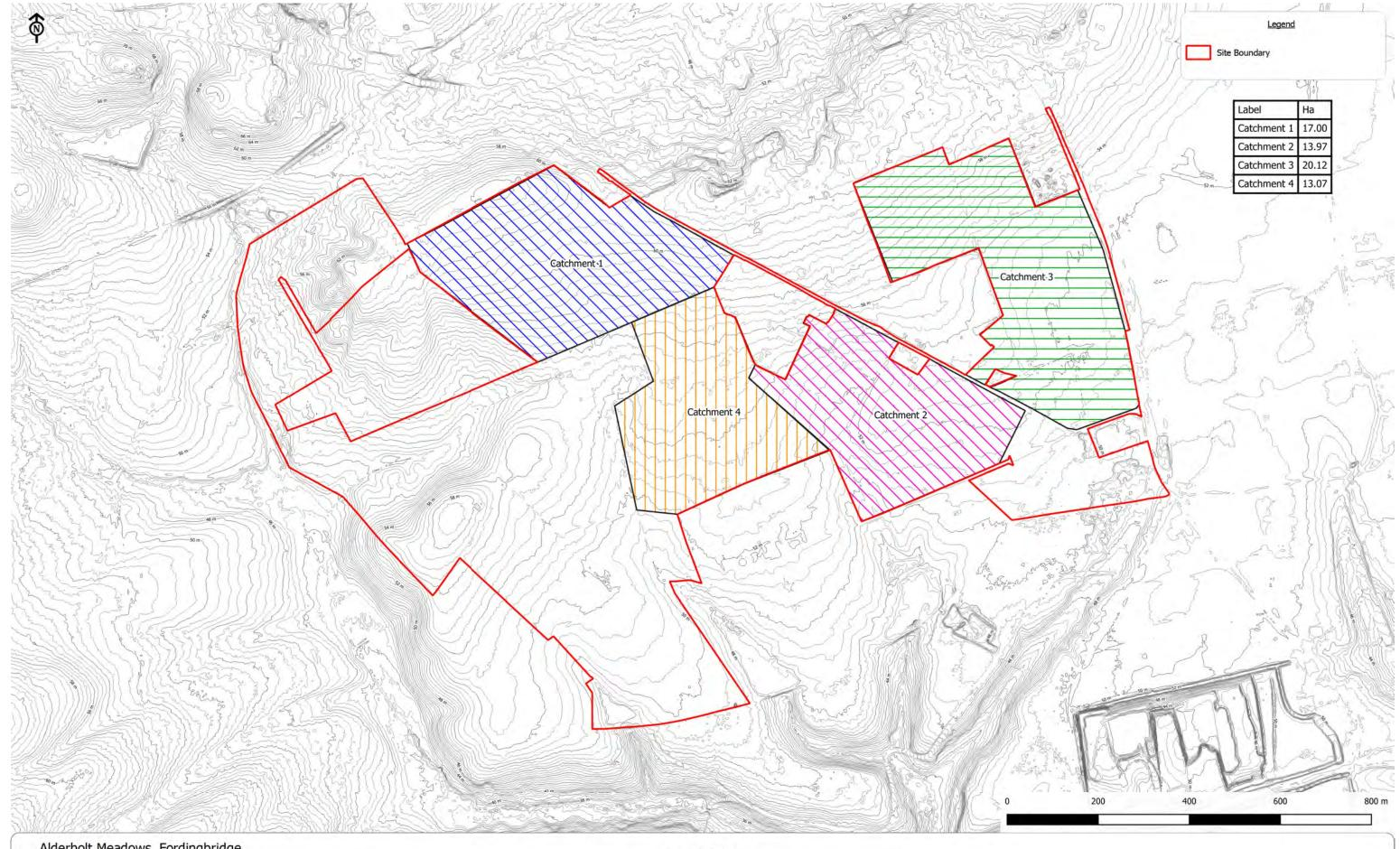
CampbellReith



Scale: 1:7500@A3
CampbellReith OS Copyright: © Crown copyright. All rights reserved. Licence number 100020027
Contains Ordnance Survey data © Crown copyright and database right 2022. Copyright © Environment Agency 2022.

Job Number: 13577
Drawn by - Checked by: RP - DS
Drg No - Status/Revision: 13577-CRH-XX-XX-FG-G-7017 - P1
File location: N:\13500 - 13749\13577 R - Land South and West of Alderholt\Project\_Workspaces\ES (pdf in Outputs)
Date (Revision History): 29/11/2022 (P1, First Issue, 29/11/22, RP)

CampbellReith



Alderholt Meadows, Fordingbridge

Client: Dudsbury Homes (Southern)

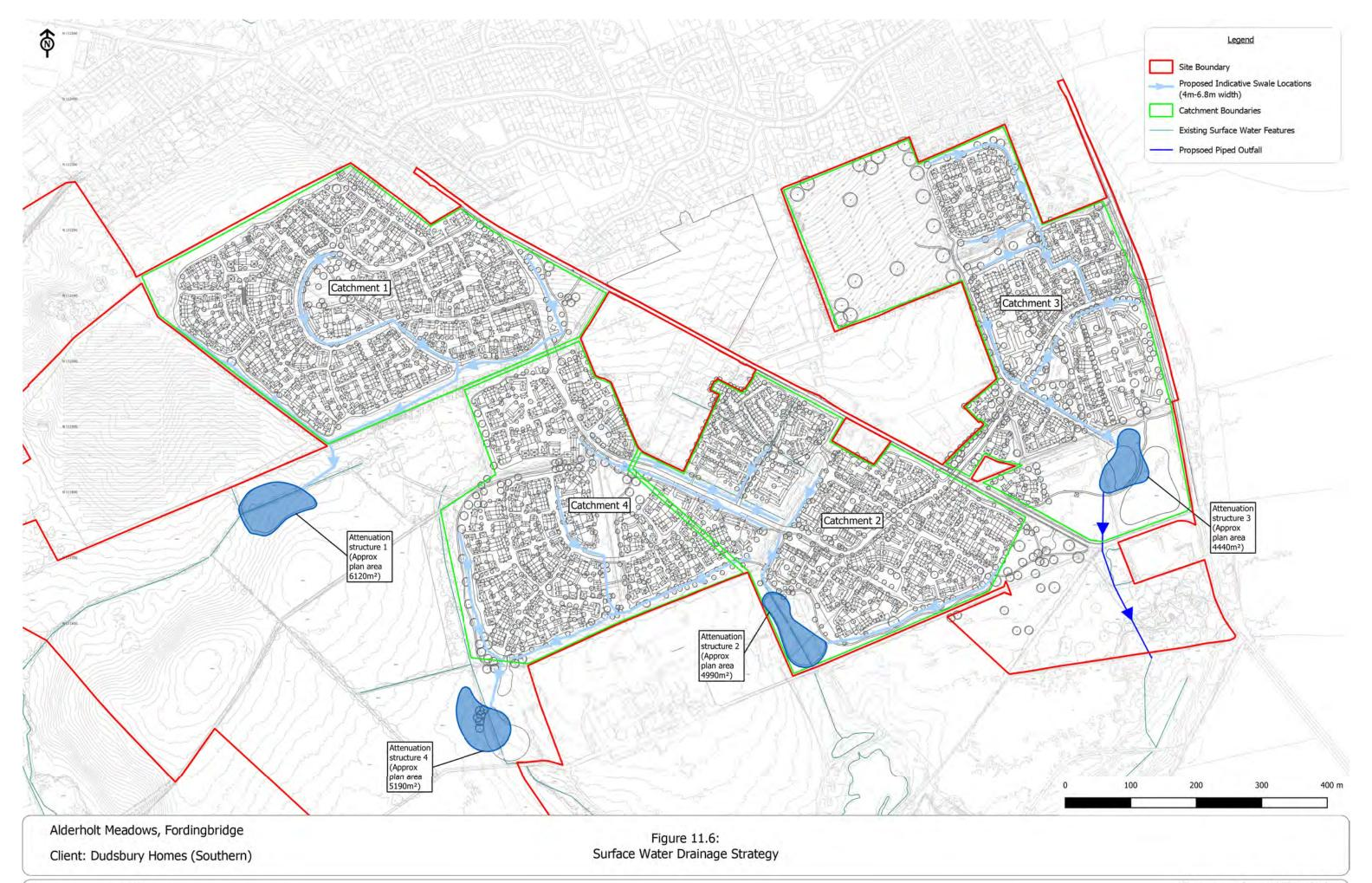
Figure 11.5: Surface water catchment areas

Scale: 1:7500@A3
CampbellReith OS Copyright: © Crown copyright. All rights reserved. Licence number 100020027
Contains Ordnance Survey data © Crown copyright and database right 2022. Copyright © Environment Agency 2022.

13577
Drawn by - Checked by: RP - DS
Drg No - Status/Revision: 13577-CRH-XXX-XX-FG-G-7018 - P1
File location: N:\13500 - \13749\\13577 R - \Land South and West of Alderholt\Project\_Workspaces\ES (pdf in Outputs)

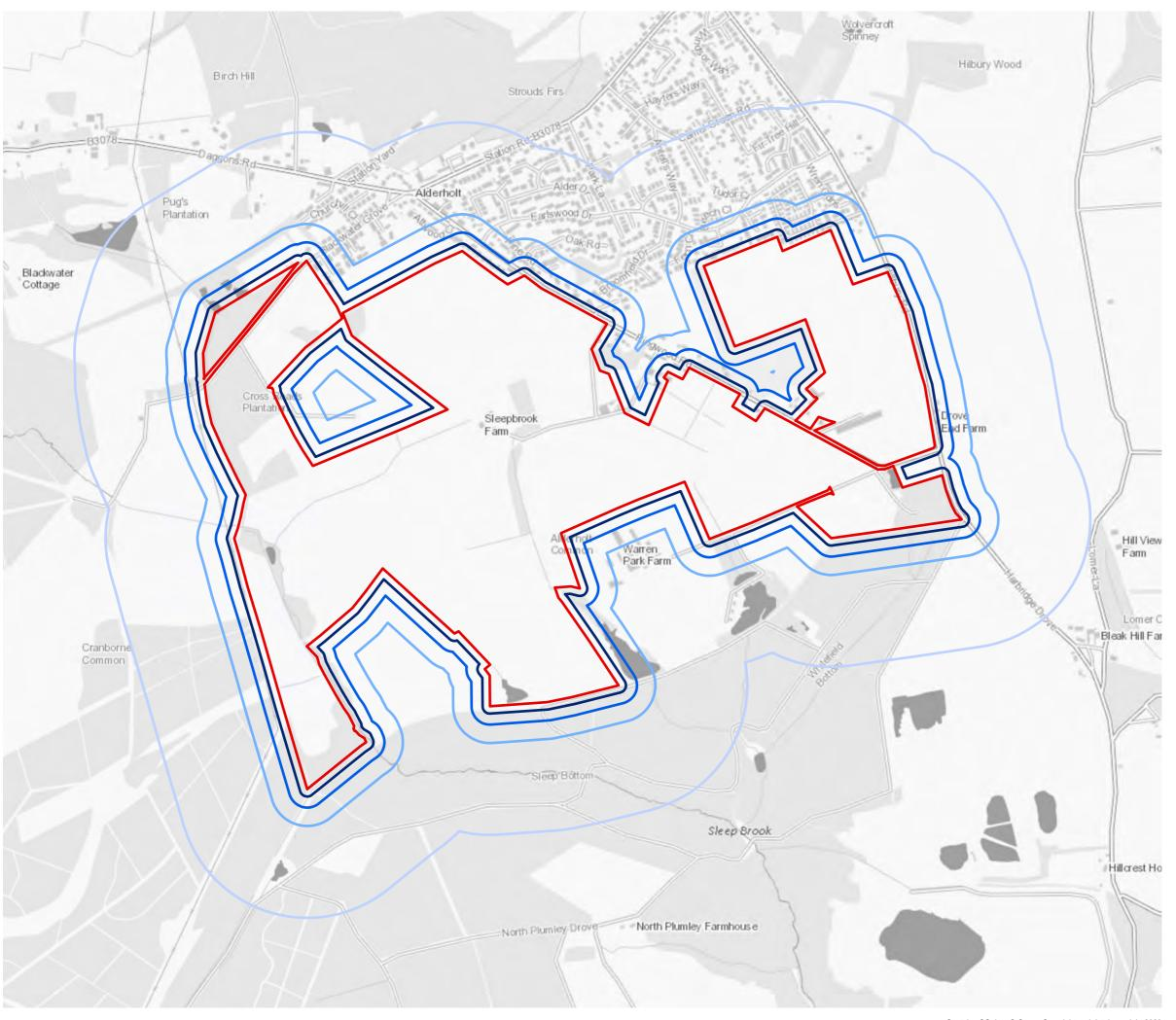
Date (Revision History): 29/11/2022 (P1, First Issue, 29/11/22, RP)

CampbellReith




Scale: 1:5000@A3
CampbellReith OS Copyright: © Crown copyright. All rights reserved. Licence number 100020027
CampbellReith Proposed Surface Water Drainage Strategy, 13577-CRH-ZZ-XX-DR-C-5050-P2 (Jan 2023)
Job Number: 13577
Drawn by - Checked by: RP - DS
Drg No - Status/Revision: 13577-CRH-XX-XX-FG-G-7019 - P2
Y:\13500 - 13749\13577 R - Land South and West of Alderholt\Project\_Workspaces\ES (pdf in Outputs)
Date (Revision History): 06/01/2023 (P1, First Issue, 29/11/22, RP; P2, Drainage Update, 06/01/23, RP)

CampbellReith









0 50 100 200 300 400 500

Project Details

WIE19098-100: Alderholt Masterplan

Figure Title

Figure 1: Construction Phase Assessment Bands

Figure Ref

WIE19098-100\_GIS\_AQ\_1A

August 2022

File Location

\\H-Incs\wiel\Projects\WIE19098\100\9\_GIS\WIE19098-100\_GIS\_AQ\

www.watermangroup.com





Site Boundary

Existing Receptors

Proposed Receptors





**Project Details** 

WIE19098-100: Alderholt Masterplan

Figure Title

Figure 2: Site Plan and Receptor Locations

Figure Ref
Date

August 2022

File Location

\\H-Incs\\wiel\Projects\\WIE19098\100\9\_GIS\\WIE19098-100\_GIS\_AQ\

www.watermangroup.com

WIE19098-100\_GIS\_AQ\_2A